


DRAWING LIST - BZA Sheet Number Sheet Name

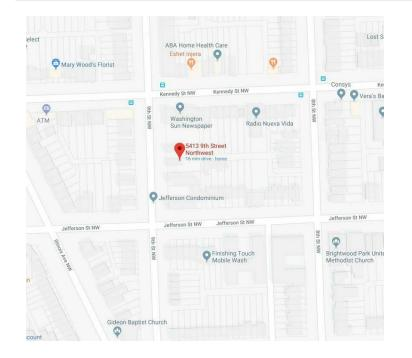
BZA01	COVER SHEET
BZA02	PHOTOS
BZA03	SITE PLAN
BZA04	PROPOSED 1ST FLOOR
BZA05	PROPOSED 2ND FLOOR
BZA06	PROPOSED 3RD FLOOR
BZA07	PROPOSED ROOF



ZONING INFO

Address:	5413 9th ST NW WASHINGTON DC 20011
SSL:	2994 0026
Zoning:	RF-1
Historic District:	N/A
Lot Area:	2000 SF
Lot Width:	20 FT
ANC:	ANC 4D

	EXISTING	ALLOWED/REQ.	PROPOSED
Land Use:	VACANT		2-Unit
			Multi-Family
# of Stories:	N/A	3 MAX	3
Rear Yard:	N/A	X FT MIN	32 FT
Side Yard:	N/A	XFT	N/A
Building Height:	N/A	35 FT MAX	35 FT
FAR:	N/A	X	N/A
Lot Occupancy:	N/A	60%	59%
Gross Building Area:	N/A	X	X SF
Pervious Surface:	N/A	10% (200 SF)	X% (X SF)
Parking:	N/A	1 Spaces	2 Spaces

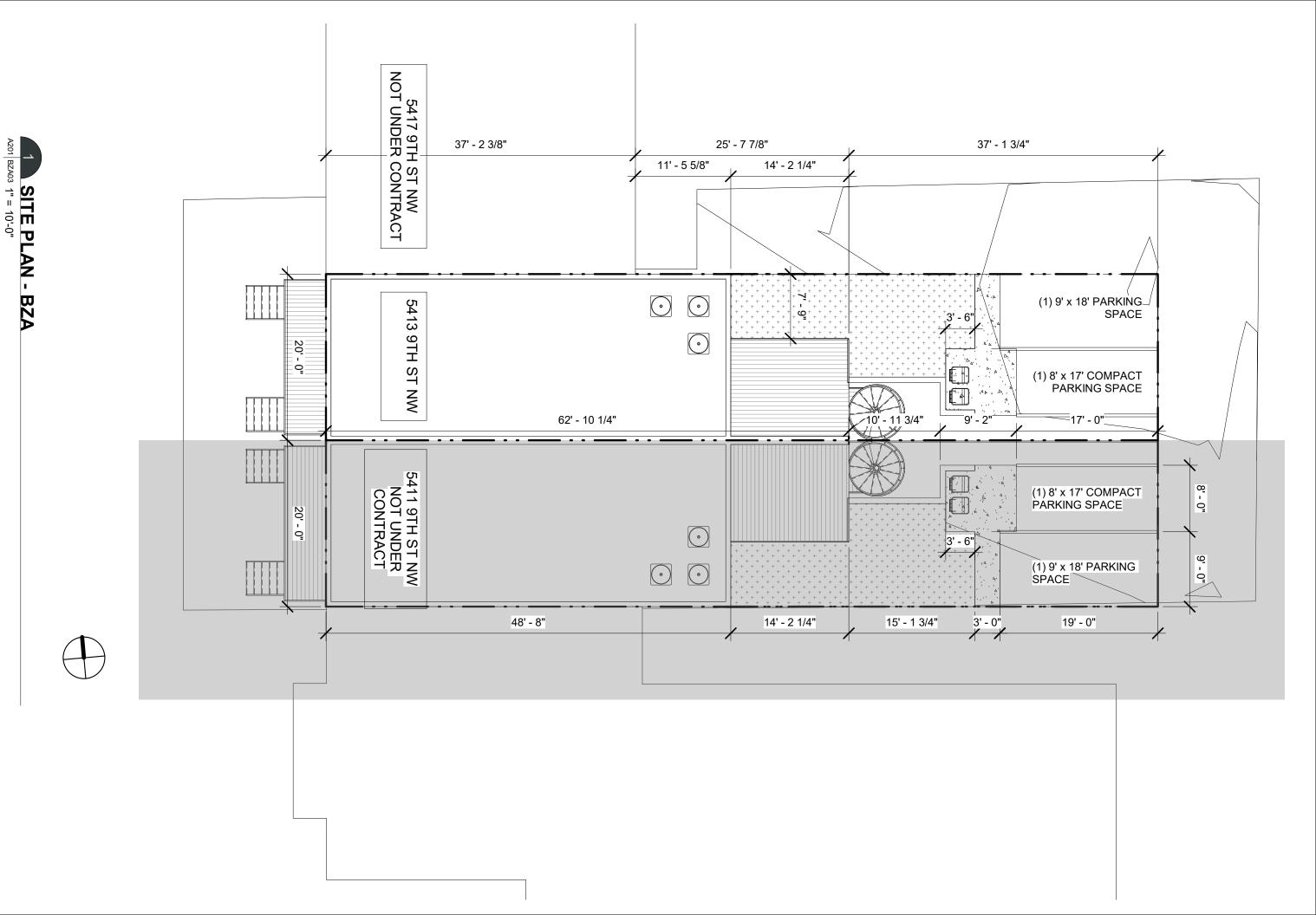


DRAWING LIST - BZA		
Sheet Number	Sheet Name	

BZA08	BUILDING SECTION
BZA09	WEST ELEVATION
BZA10	EAST ELEVATION
BZA11	NORTH ELEVATION
BZA12	SOUTH ELEVATION
BZA13	SOLAR STUDY - SUMMER
BZA14	SOLAR STUDY - WINTER
BZA15	3D RENDERING

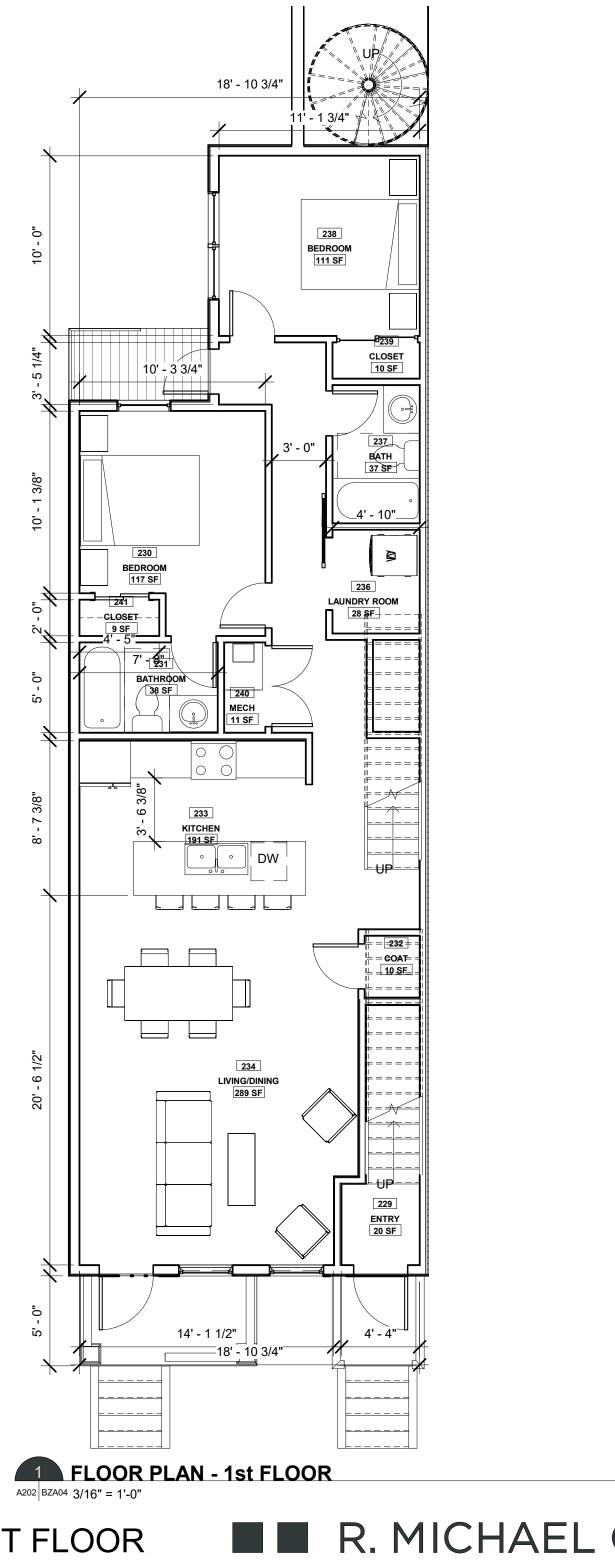




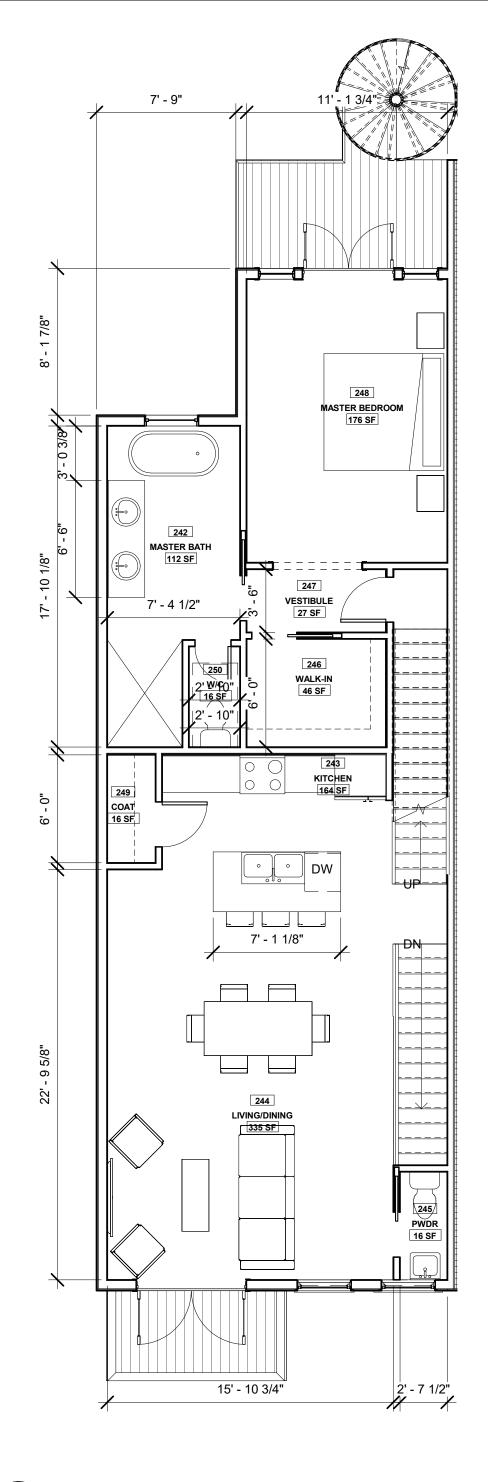






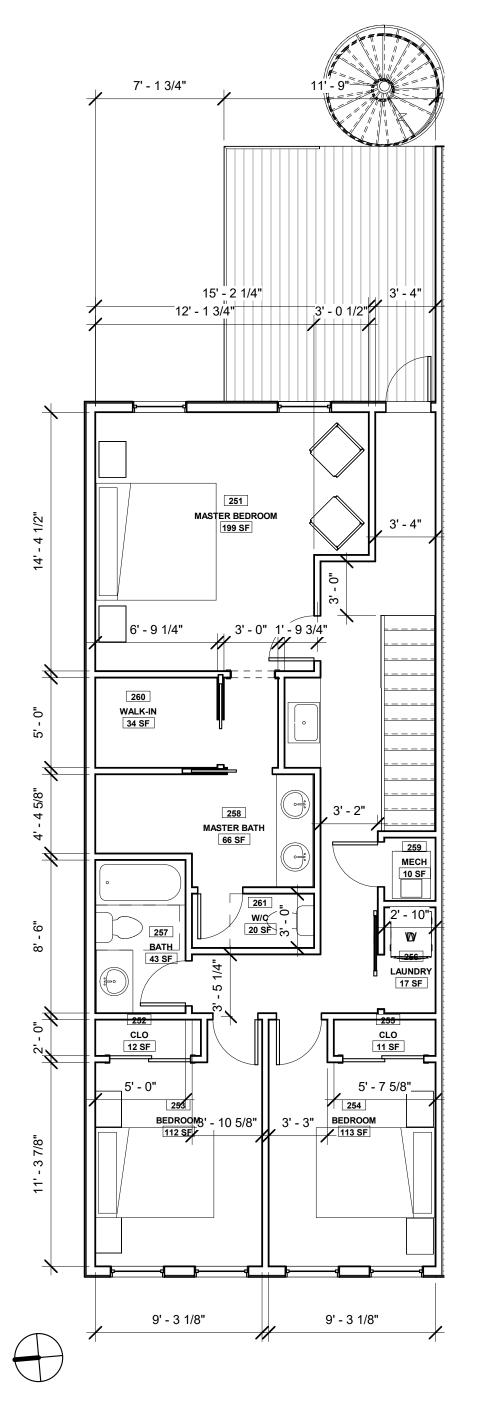




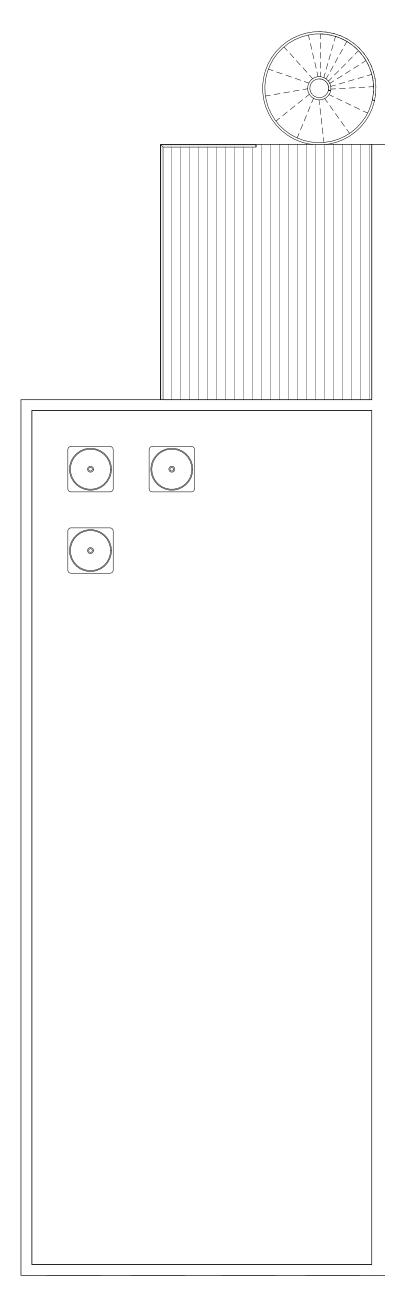




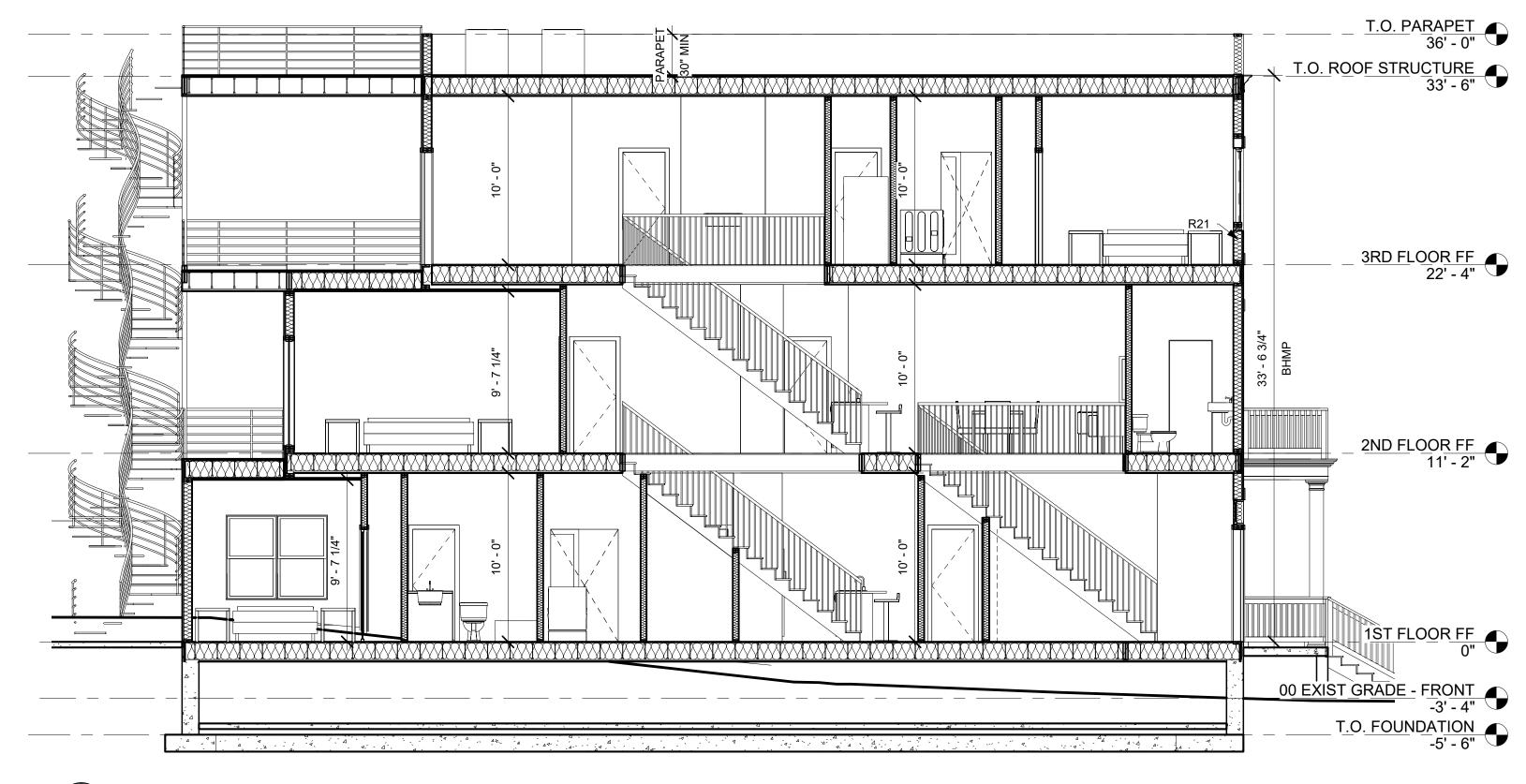













LONGITUDINAL SECTION - BZA

A101 BZA08 3/16" = 1'-0"

BUILDING SECTION

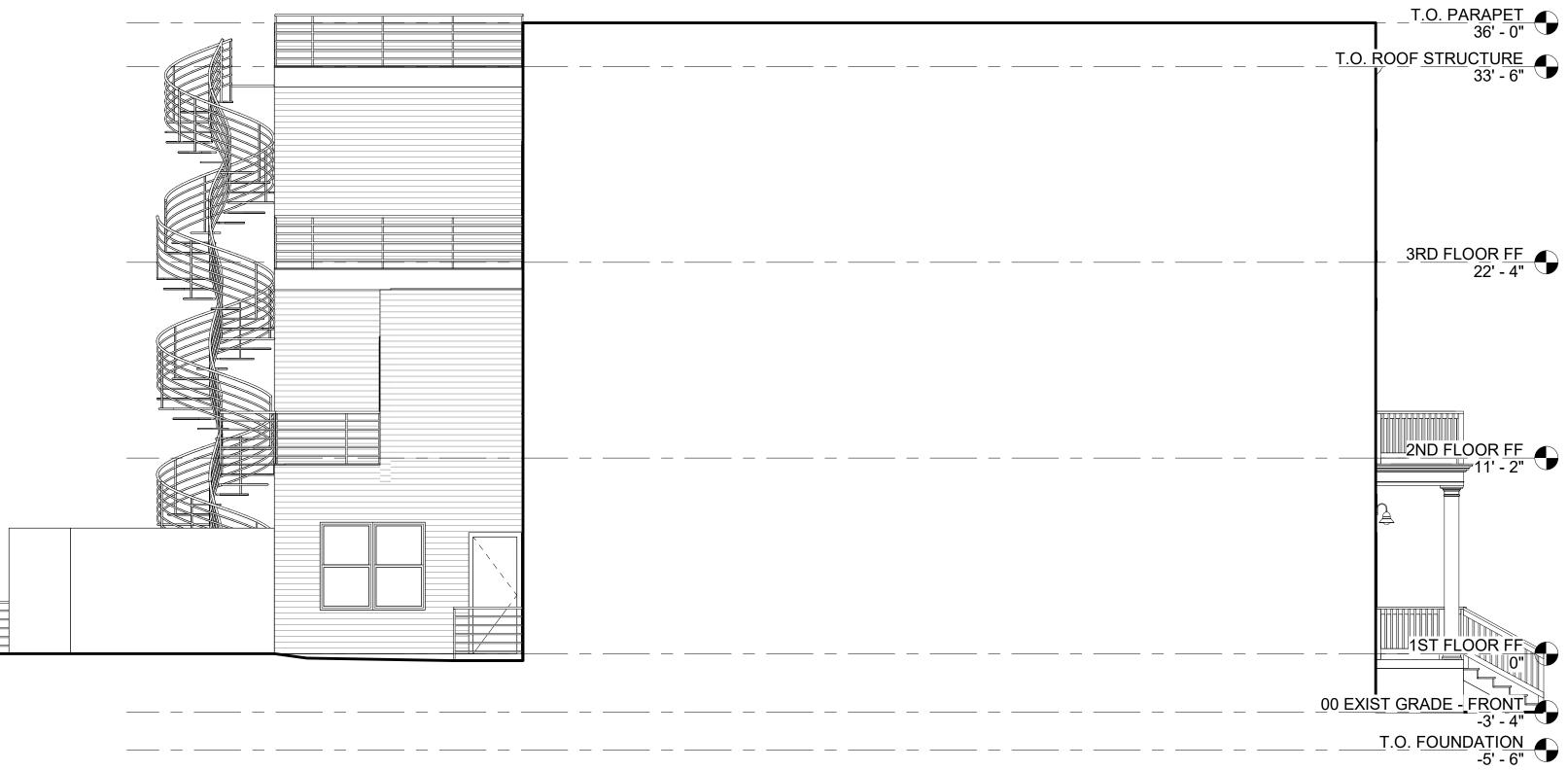














SOUTH ELEVATION

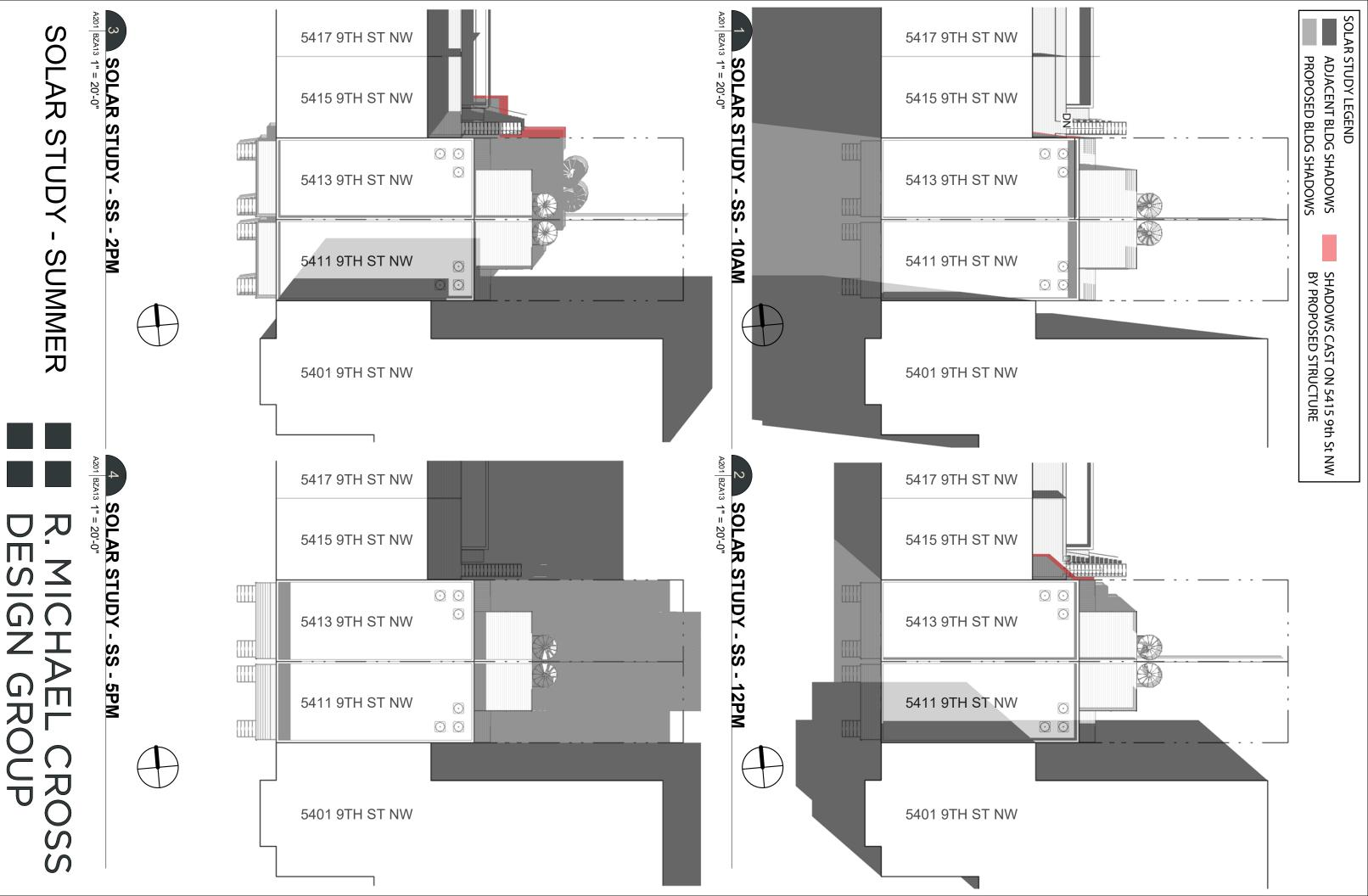


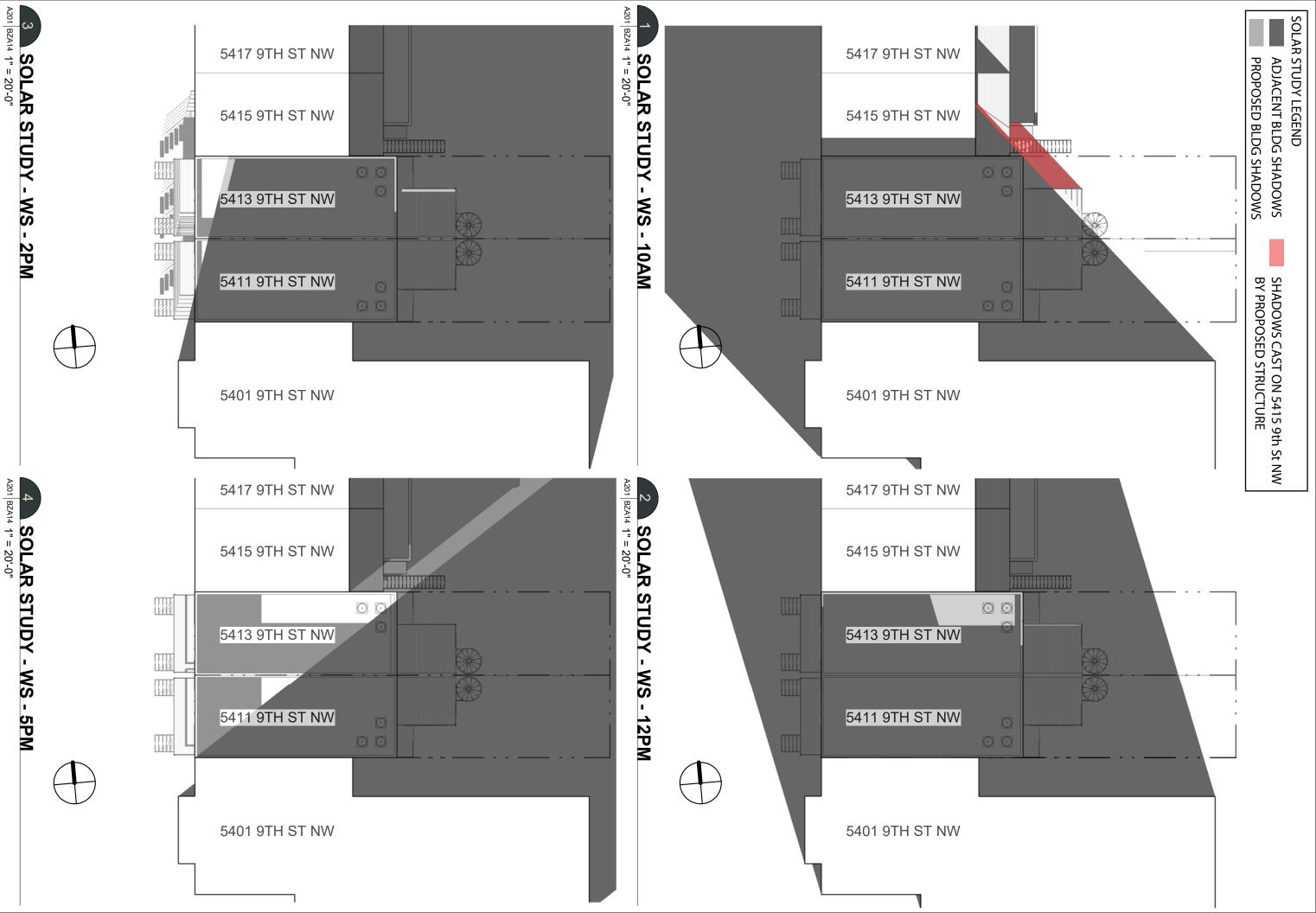




NORTH ELEVATION







SOLAR STUDY - WINTER

m

